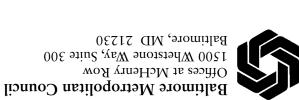



U.S. POSTAGE ${\tt GRAUNATS}$ **PRESORTED**

BALTIMORE, MD **DIA9**

PERMIT NO. 5415





above, ample parking, and a Harris-Teeter grocery store. five-story office building, street level retail with apartments When completed in 2011, McHenry Row will include a Fort Avenue in the Locust Point section of Baltimore City. mixed-use development adjacent to Key Highway and East In September, 2010, BMC moved to McHenry Row, a new

What is the Baltimore Metropolitan Council?

Our Mission

The Baltimore Metropolitan Council is committed to identifying regional interests and developing collaborative strategies, plans and programs which will improve the quality of life and economic vitality throughout the region.

Who We Are

BMC is the organization of the region's elected executives. The BMC Board is composed of the Mayor of Baltimore, the executives of Anne Arundel, Baltimore, Harford and Howard counties, and a member of the Carroll County Board of Commissioners. BMC's staff works closely with the staffs of member jurisdictions.

History

BMC carries on a tradition of formal regional planning that began half-a-century ago in 1956, when the Baltimore Regional Planning Council was created within the Maryland Department of Planning. In 1963, the Regional Planning Council (RPC) emerged as a separate state agency. In 1989 the name of the organization was changed to Baltimore Regional Council of Governments (BRCOG) to reflect the RPC's resolve to serve as the regional voice of local government. In 1992, recognizing the need for a smaller, more efficient organization, the Maryland General Assembly dissolved BRCOG and created BMC as a private nonprofit organization of the region's elected executives.

BMC BOARD OF DIRECTORS 2010

John R. Leopold
Anne Arundel County Executive

Stephanie Rawlings-Blake Mayor, Baltimore City

James T. Smith Jr.

Baltimore County Executive

Dean L. Minnich Carroll County Board of Commissioners

David R. Craig
Harford County Executive

Ken Ulman Howard County Executive

SENIOR STAFF

Larry W. Klimovitz Executive Director

Harry Bain

Director, Cooperative Purchasing

Gould Charshee Water Resources Manager

Barbara Herron Communications Officer

Mary Logan Manager, Regional Information Center

Mike Kelly Coordinator, Business Development and Governmental Relations

TRANSPORTATION DIVISION

Todd Lang *Director*

Regina Aris Assistant Director and Manager, Policy Development

Dunbar Brooks

Manager, Data Development

A Message from the 2011 Chair

It's a great honor to serve as chair of the Baltimore Metropolitan Council in 2011. BMC is a unique and important forum for the region's elected executives to work together to solve problems, and make the Baltimore region better, safer and stronger.

In the last few years the Baltimore region has made great progress in the areas of cooperative purchasing of energy, watershed management, emergency preparedness and regional transportation planning. These efforts are helping all the member jurisdictions work more cost-effectively in these fiscally challenging times, and also work together in ways that directly benefit our residents. The rapid, coordinated response to the November, 2010, tornado in Baltimore City and County

is but one example.


BMC has also opened a dialogue on sustainability and is working to open lines of communication among the jurisdictions to explore cost-saving and environmentally sound practices throughout the region.

Over the next year, I look forward to continue making progress on these issues and others as BMC strives to make the region a better place to live and work.

Styling Bline

Stephanie Rawlings-Blake, Mayor, Baltimore City





Permits issued in FY 2010

New residential 5,657 units \$802,088,048

New Non-residential 148 buildings \$784,569,114

Largest Permits Issued

Patapsco Waste Water Treatment Plant \$150,000,000

> School Building, Carver Center \$58,704,000

Little Patuxent Water Reclamation Plant \$40,000,000

Source: BMC's Building Permit Data System

Visit www.baltometro.org

for current schedule of meetings and activities

SUNDAY	MONDAY	TUESDAY	WEDNESDAY	THURSDAY	FRIDAY	SATURDAY
						1
2	3	4	5	6	7	8
			Citizens Advisory Committee			
9	10	11	5:30 p.m.	13	14	15
16	17	18	19	20	21	22
	Martin Luther King Day BMC Offices Closed					
23	24	25	26	27	28	29
30	31	BRTB				
		9:00 a.m.				

Every new construction project and any significant improvement to an existing structure requires a building permit. BMC's member jurisdictions, as well as the City of Annapolis and the towns of Aberdeen, Bel Air and Havre de Grace, issue permits in the Baltimore region.

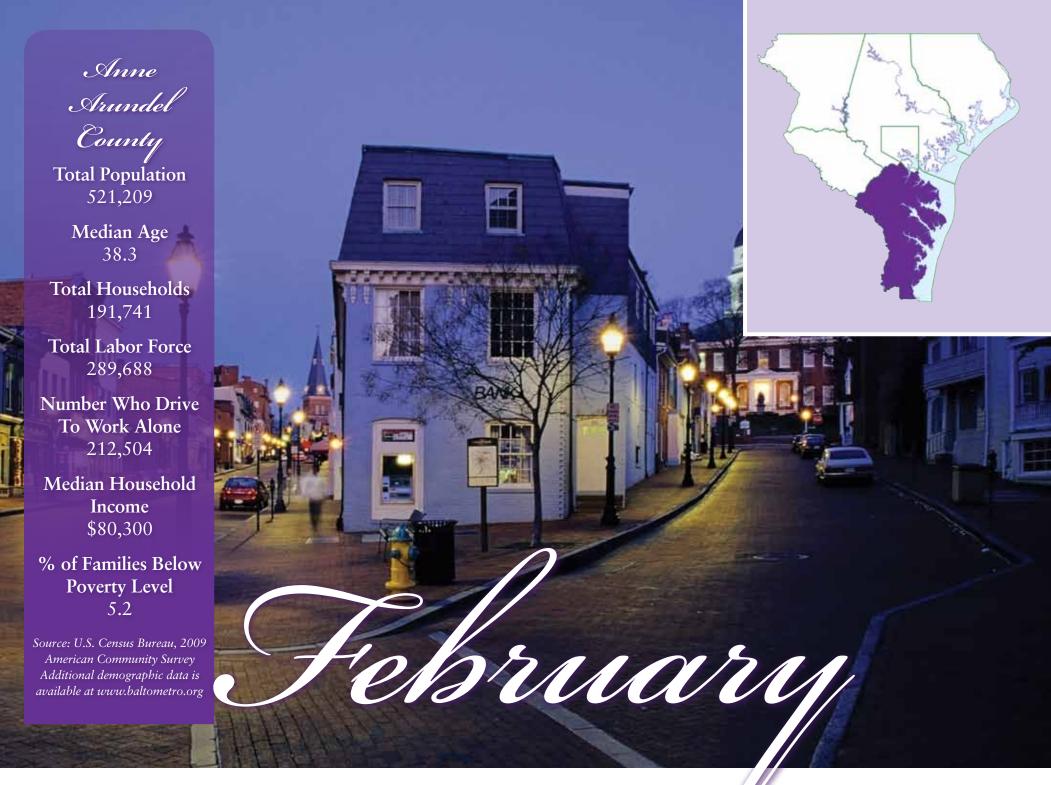
BMC has been compiling the region's building permit information for many years.

The resulting database, collected from all permits with a value of \$10,000 or more, provides a continual record of plans for new and renovated residential, commercial/industrial and institutional building projects. The BMC staff uses this information as an indicator of new regional development patterns.

Specialty contractors, real estate analysts, economic development professionals and others may subscribe to the Building Permit Database, through either the printed monthly, quarterly and annual reports or the searchable online database, which is updated weekly. Contact the Regional Information Center at 410-732-9570 or *mlogan@baltometro.org* to learn more.

De	cem	ber	•			
Su	Мо	Tu	We	Th	Fr	Sa
			1	2	3	4
5	6	7	8	9	10	11
12	13	14	15	16	17	18
19	20	21	22	23	24	25
26	27	28	29	30	31	

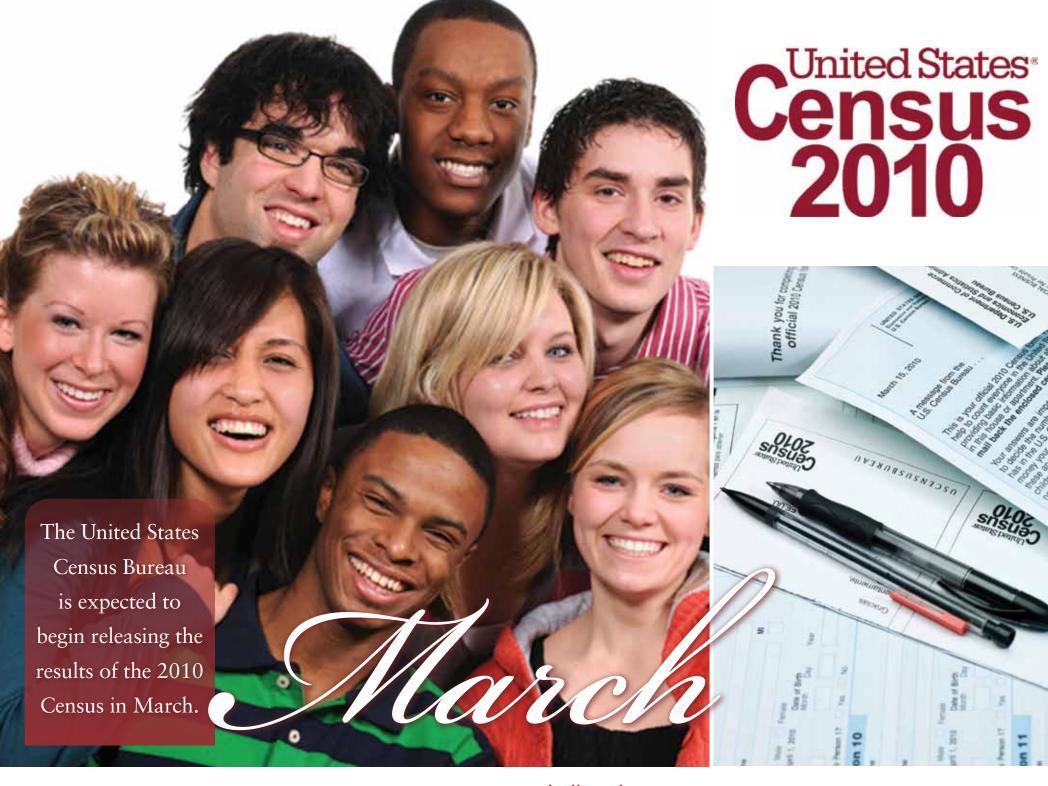
Fel	oru	ary				
Su	Mo	Tu	We	Th	Fr	S
		1	2	3	4	5
6	7	8	9	10	11	1
13	14	15	16	17	18	1
20	21	22	23	24	25	2
27	28					



Visit www.baltometro.org for current // schedule of meetings and activities

SUNDAY	MONDAY	TUESDAY	WEDNESDAY	THURSDAY	FRIDAY	SATURDAY
		1	2	3	4	5
			Citizens Advisory Committee 5:30 p.m.			
6	7	8	9	10	11	12
13	14	15	16	17	18	19
20	21	22	23	24	25	26
	Presidents' Day BMC Offices Closed	BRTB 9:00 a.m.				
27	28					

aı	ıua	ry					M	[a	rch	ı			
Su	Мо	Tu	We	Th	Fr	Sa	S	1	Мо	Tu	We	Th	_
)	31					1				1	2	3	
	3	4	5	6	7	8	6		7	8	9	10	
	10	11	12	13	14	15	1.	3	14	15	16	17	
,	17	18	19	20	21	22	2)	21	22	23	24	1
	24	25	26	27	28	29	2	7	28	29	30	31	



Visit www.baltometro.org for current schedule of meetings and activities

SUNDAY	MONDAY	TUESDAY	WEDNESDAY	THURSDAY	FRIDAY	SATURDAY
		1	2	3	4	5
			Citizens Advisory Committee 5:30 p.m.			
6	7	8	9	10	11	12
13	14	15	16	17	18	19
Daylight Savings Time Begins						
20	21	22	23	24	25	26
		BRTB 9:00 a.m.				
27	28	29	30	31		

The United States Census Bureau is expected to begin releasing the results of the 2010 Census in March. This was one of the shortest censuses in history, comprised of only 10 questions. It included questions about the number of people living in the household, their sex. age. Hispanic origin and race.

sex, age, Hispanic origin and race.
The old "long form," which asked for

more detailed information, has been replaced by the ongoing American Community Survey (ACS) which is sent separately from the decennial census to a much smaller portion of the population.

BMC uses data from the census and ACS in its transportation planning work to track trends in the population of each jurisdiction

and where people live and work. Data from the census and ACS is also used to generate Community Profiles, 8-10 page compilations of data and information about each of the 94 Regional Planning Districts (RPDs) in the region, each jurisdiction as a whole, and the entire region. Community Profiles are available at www.baltometro.org.

Fel	oru	ary				
Su	Mo	Tu	We	Th	Fr	Sa
		1	2	3	4	5
6	7	8	9	10	11	12
13	14	15	16	17	18	19
20	21	22	23	24	25	26
27	28					

Ap	ril					
Su	Mo	Tu	We	Th	Fr	Sa
					1	2
3	4	5	6	7	8	9
10	11	12	13	14	15	16
17	18	19	20	21	22	23
24	25	26	27	28	29	30



SUNDAY	MONDAY	TUESDAY	WEDNESDAY	THURSDAY	FRIDAY	SATURDAY
					1	2
3	4	5	6	7	8	9
			Citizens Advisory			
			Committee 5:30 p.m.			
10	11	12	13	14	15	16
17	18	19	20	21	22	23
					Good Friday	
					Good Friday BMC Offices Closed	
24	25	26	27	28	29	30
		BRTB 9:00 a.m.				

Ma	irch	l					I	Ma	ıy					
Su	Mo	Tu	We	Th	Fr	Sa	- 5	Su	Mo	Tu	We	Th	Fr	Sa
		1	2	3	4	5	_	1	2	3	4	5	6	7
6	7	8	9	10	11	12		8	9	10	11	12	13	14
13	14	15	16	17	18	19]	15	16	17	18	19	20	21
20	21	22	23	24	25	26	2	22	23	24	25	26	27	28
27	28	29	30	31			2	29	30	31				







Visit www.baltometro.org

for current schedule of meetings and activities

SUNDAY	MONDAY	TUESDAY	WEDNESDAY	THURSDAY	FRIDAY	SATURDAY
1	2	3	4	5	6	7
			Citizens Advisory Committee 5:30 p.m.			
8	9	10	11	12	13	14
15	16	17	18	19	20	21
22	23	24	25	26	27	28
		BRTB 9:00 a.m.				
29	30	31				
	Memorial Day BMC Offices Closed					

May is the beginning of ground-level ozone season, that time of the year when longer days and warmer temperatures combine with emissions to create air pollution. Since almost 1/3 of those emissions come from vehicles, BMC and the Clean Commute Partnership have designated May 2011 as Clean Commute Month for the 14th consecutive year.

Residents are encouraged to try a cleaner way to get to work by taking transit, carpooling, walking, or riding a bike. Drivers are also encouraged to keep their vehicles well-maintained to increase fuel efficiency – and reduce emissions.

Bike to Work Day, on the third Friday in May, features rallies in each of BMC's member

jurisdictions to acknowledge regular bicycle commuters and encourage others to try this clean alternative to driving.

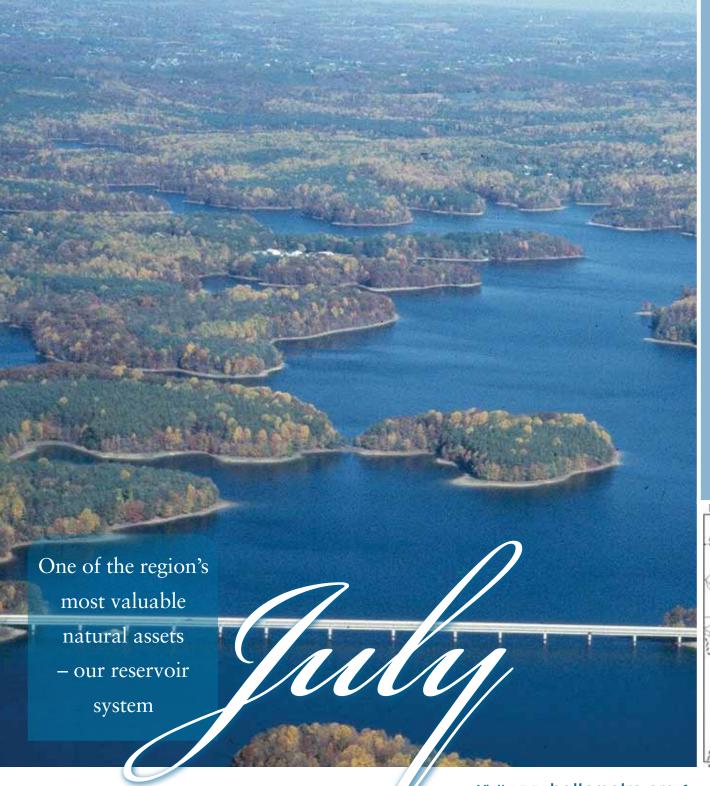
Look for BMC staff at the Flower Mart, Towsontown Festival, and other events in the region in May, and visit www.cleancommute. com or www.bike2workcentralmd.com to learn

Аp	ril						Jui	ne					
Su	Mo	Tu	We	Th	Fr	Sa	Su	Mo	Tu	We	Th	Fr	
					1	2				1	2	3	
3	4	5	6	7	8	9	5	6	7	8	9	10	
10	11	12	13	14	15	16	12	13	14	15	16	17	
17	18	19	20	21	22	23	19	20	21	22	23	24	
24	25	26	27	28	29	30	26	27	28	29	30		



Visit www.baltometro.org for current schedule of meetings and activities

SUNDAY	MONDAY	TUESDAY	WEDNESDAY	THURSDAY	FRIDAY	SATURDAY
			Citizens Advisory Committee 5:30 p.m.	2	3	4
5	6	7	8	9	10	11
12	13	14	15	16	17	18
19	20	21	22	23	24	25
26	27	BRTB 9:00 a.m.	29	30		



Gallons of Reservoir Water Consumed FY 2010

Anne Arundel County ~ 2.2 billion

Baltimore City ~ 26.3 billion

Baltimore County ~ 26.3 billion

Carroll County ~ 719 million

Harford County ~ 1.8 billion

Howard County ~ 7.6 billion

ADAMS COUNTY, PA

CARROLL ODERTY

Prettybory fosserver
Water/sines

Lectr Reserver
Water/sines

Lectr Reserver
Watershed

Leberty Reserver
Watershed

BALTIMORE COUNTY

BALTIMORE CITY

BALTIMORE CITY

Visit www.baltometro.org for current schedule of meetings and activities

SUNDAY	MONDAY	TUESDAY	WEDNESDAY	THURSDAY	FRIDAY	SATURDAY
					1	2
3	4	5	6	7	8	9
3	4	3	0	/	0	9
	Independence Day BMC Offices Closed		Citizens Advisory Committee 5:30 p.m.			
10	11	12	13	14	15	16
17	18	19	20	21	22	23
24	25	26	27	28	29	30
31						
31		BRTB 9:00 a.m.				

The Loch Raven, Prettyboy and Liberty Reservoirs together provide high-quality water for approximately 1.8 million people in Baltimore City and the five surrounding counties. Baltimore City owns the three reservoirs and operates the regional water system.

BMC's Reservoir Watershed Management

Program, which dates to 1984, was developed by the region's six local governments and key state agencies to monitor water quality trends, promote policies and actions to protect the watersheds, and address emerging issues that could affect one or more of the lakes.

The 2005 Reservoir Agreement, signed by

local elected executives and the secretaries of the Maryland Departments of Agriculture and the Environment, has the fundamental goal of ensuring that the three reservoirs and their respective watersheds will continue to serve as sources of high-quality water for the Baltimore metropolitan water-supply system.

Jui	ıe						Au	gus	t	
Su	Mo	Tu	We	Th	Fr	Sa	Su	Mo	Tu	We
			1	2	3	4		1	2	3
5	6	7	8	9	10	11	7	8	9	10
12	13	14	15	16	17	18	14	15	16	17
19	20	21	22	23	24	25	21	22	23	24
26	27	28	29	30			28	29	30	31

4 5 6

11 12 13 18 19 20

25 26 27



SUNDAY	MONDAY	TUESDAY	WEDNESDAY	THURSDAY	FRIDAY	SATURDAY
	1	2	3	4	5	6
			Citizens Advisory Committee 5:30 p.m.			
7	8	9	10	11	12	13
14	15	16	17	18	19	20
21	22	23	24	25	26	27
		BRTB 9:00 a.m.				
28	29	30	31			

Carroll County Board of Commissioners

Doug Howard, District 5

Robin Bartlett Frazier, District 1 Haven N. Shoemaker Jr., District 2

David H. Roush, District 3 Richard S. Rothschild, District 4 July September Su Mo Tu We Th Fr Sa Su Mo Tu We Th Fr Sa 31 1 2 3 4 5 6 7 8 9

10 11 12 13 14 15 16 11 12 13 14 15 16 17 17 18 19 20 21 22 23 18 19 20 21 22 23 24 24 25 26 27 28 29 30 25 26 27 28 29 30

1 2 3

EMERGENCIES DEMAND THE RIGHT SUPPLIES.

A portable radio. A flashlight with batteries. At least a gallon of water a day, per person, for three days. These simple items can help you and your family get through the first 72 hours after an emergency, until basic services are restored. Take the time to prepare today, and you'll have less to worry about when it really matters.

A message from the Baltimore Metropolitan Council

and your local emergency responders.

READY? SET? GOOD.













SUNDAY	MONDAY	TUESDAY	WEDNESDAY	THURSDAY	FRIDAY	SATURDAY
				1	2	3
4	5	6	7	8	9	10
	Labor Day BMC Offices Closed		Citizens Advisory Committee 5:30 p.m.			
11	12	13	14	15	16	17
18	19	20	21	22	23	24
25	26	27	28	29	30	
		BRTB 9:00 a.m.				

The Baltimore Urban Area Work Group (UAWG), a committee of emergency planners and first responders, meets regularly to evaluate the needs of the region, and directs the use of federal Homeland Security funds for equipment, training and outreach. BMC staff works closely with the Baltimore Regional Transportation Board (BRTB) and UAWG to prepare the region to respond to any emergency.

Through the UAWG's Public Information Officers Subcommittee, BMC coordinates the *Ready? Set? Good* public outreach campaign. In 2010, household preparedness messages were disseminated through radio and TV outlets, and on MTA buses. The messages generated more than 7,600 visits to *www.readysetgood.org*.

The BRTB's Transportation and Public Works Subcommittee and UAWG are developing a computer model to help coordinate traffic in

the event of a large evacuation.

Large evacuations would impact multiple jurisdictions. Coordination between responders is critical. One way to improve coordination and identify problem areas is through exercises. Last year the region conducted a daylong tabletop exercise for local, state and federal agencies to discuss how they would respond to various emergencies.


Au	August											
Su	Mo	Tu	We	Th	Fr	Sa						
	1	2	3	4	5	6						
7	8	9	10	11	12	13						
14	15	16	17	18	19	20						

21 22 23 24 25 26 27

28 29 30 31

Ot	tob	-				
Su	Мо	Tu	We	Th	Fr	S
30	31					
2	3	4	5	6	7	8
9	10	11	12	13	14	1
16	17	18	19	20	21	2
23	24	25	26	27	28	2

October



Visit www.baltometro.org for current schedule of meetings and activities

SUNDAY	MONDAY	TUESDAY	WEDNESDAY	THURSDAY	FRIDAY	SATURDAY
						1
2	3	4	5	6	7	8
		T		0	/	0
			Citizens Advisory Committee 5:30 p.m.			
9	10	11	12	13	14	15
	Columbus Day BMC Offices Closed					
16	17	18	19	20	21	22
23	24	25	26	27	28	29
20	24					
30	31	BRTB 9:00 a.m.				

Sej	oten	nbe	r				November						
Su	Mo	Tu	We	Th	Fr	Sa	Su	Мо	Tu	We	Th	Fr	Sa
				1	2	3			1	2	3	4	5
4	5	6	7	8	9	10	6	7	8	9	10	11	12
1	12	13	14	15	16	17	13	14	15	16	17	18	19
18	19	20	21	22	23	24	20	21	22	23	24	25	26
25	26	27	28	29	30		27	28	29	30			

Baltimore Regional Transportation Network







Visit www.baltometro.org for current schedule of meetings and activities

SUNDAY	MONDAY	TUESDAY	WEDNESDAY	THURSDAY	FRIDAY	SATURDAY
		1	2	3	4	5
			Citizens Advisory Committee 5:30 p.m.			
6	7	8	9	10	11	12
Daylight Savings Time Ends					Veterans' Day BMC Offices Closed	
13	14	15	16	17	18	19
20	21	22	23	24	25	26
		BRTB 9:00 a.m.		Thanksgiving Holiday BMC Offices Closed	Thanksgiving Holiday BMC Offices Closed	
27	28	29	30			

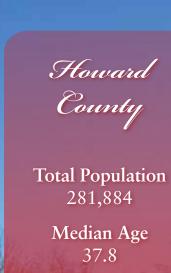
Like many urban areas in the country, the Baltimore region has an extensive transportation network — including highways, local streets, suburban and rural roads, bus lines, train lines, sidewalks and bicycling paths. All of these modes of transportation have one thing in common: they help people

and goods get where they need to go.

A great deal of money and time goes into maintaining and improving these modes of transportation. As a result, it is the responsibility of the Baltimore Regional Transportation Board (BRTB) to update the plan every four years.

Plan It 2035 is the next Long-Range Transportation Plan for the Baltimore Region. With a scheduled November 2011 adoption date, Plan It 2035 is being developed with local, state, and federal agency transportation professionals, area business leaders, community advocates, and many other interested stakeholders.

Oc	October Su Mo Tu We Th Fr Sa						De	cem	ber				
Su	Mo	Tu	We	Th	Fr	Sa	Su	Mo	Tu	We	Th	Fr	Sa
30	31					1					1	2	3
2	3	4	5	6	7	8	4	5	6	7	8	9	10
9	10	11	12	13	14	15	11	12	13	14	15	16	17
16	17	18	19	20	21	22	18	19	20	21	22	23	24
23	24	25	26	27	28	29	25	26	27	28	29	30	31



Total Households 100,979

Total Labor Force 160,906

Number Who Drive To Work Alone 119,824

Median Household Income \$101,940

% of Families Below Poverty Level 2.0

Source: U.S. Census Bureau, 2009 American Community Survey Additional demographic data is available at www.baltometro.org



Visit www.baltometro.org for current schedule of meetings and activities

SUNDAY	MONDAY	TUESDAY	WEDNESDAY	THURSDAY	FRIDAY	SATURDAY
				1	2	3
4	5	6	7	8	9	10
			Citizens Advisory Committee 5:30 p.m.			
11	12	13	14	15	16	17
18	19	20	21	22	23	24
		BRTB				
		9:00 a.m.				
25	26	27	28	29	30	
	Christmas Holiday BMC Offices Closed					

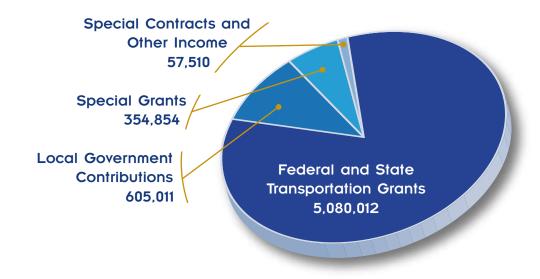
November						
Su	Мо	Tu	We	Th	Fr	Sa
		1	2	3	4	5
6	7	8	9	10	11	12
13	14	15	16	17	18	19
20	21	22	23	24	25	26
27	28	29	30			

Although contributions from local governments and revenue from special contracts declined, total revenue increased by more than \$800,000. Revenue from federal and state transportation grants accounted for most of the increase.

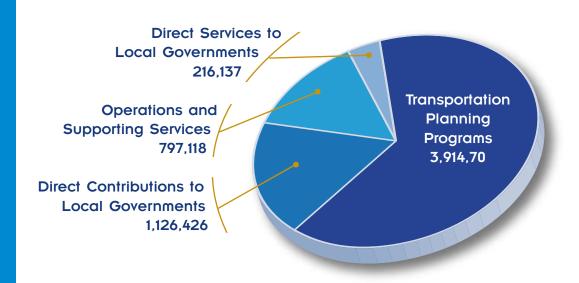
Local government contributions declined by about \$4,500, but the amount passed directly to local governments by the Metropolitan Planning Organization (MPO) increased by more than \$400,000. Spending on transportation planning programs increased by more than \$360,000.

Although operating costs increased by \$57,000, that figure includes BMC's moving expenses. BMC ended the year with \$43,000 in retained earnings.

Revenue \$6,097,387



Expenditures \$6,054,390



BMC PUBLICATIONS

2007 On Board Transit Survey; BMC Analysis. 2010.

Analysis of data from a transit ridership survey conducted on various transit modes in 2007 and 2008 by the Maryland Transit Administration, as part of their preparations for the proposed Red Line. Online at www.baltometro.org/reports/On-Board-Transit-Survey-2007.pdf.

Annual Report 2009. December 2009.

Annual report of the Baltimore Metropolitan Council. Online at www.baltometro.org/reports/BMCAnnual2009.pdf.

Baltimore Region FY 2011 Unified Planning Work Program for Transportation Planning. April 2010.

Annual report detailing work to be accomplished. Online at www.baltometro.org/UPWP/UPWP2011.pdf.

Baltimore Region Transportation Improvement Program 2010-2013. July 2009.

Lists timing, cost and rationale for transportation improvements to be made in the region over the next five years. Online at www.baltometro.org/TIP/TIP2010_13Final.pdf.

Baltimore Regional Roadway Congestion Trends Analysis 1998-2008.

Comparison of BMC's activities and findings in collecting and analyzing morning rush hour travel times and speeds in fall 1998, 2002 and 2008 using Global Positioning System and Geographic Information System technology. Updates some earlier congestion monitoring reports. Online at www.baltometro.org/reports/GPS1998_2008.pdf.

Baltimore Reservoir Watershed Management Program: Biennial Progress Report for 2006-2007. August 2009.

Focuses on the status of some 93 different commitments to improving water quality that were made in the 2005 Action Strategy. Online at www.baltometro.org/RWP/RWPProgressReport2006-2007.pdf

Bicycle Commuter Resource Guide for the Baltimore Region. 2009.

Explains how to get ready to ride safely to work. Details include rules of the road, how to outfit your bike and great places to ride. Online at www.baltometro.org/bike/BikeCommuterGuide_Employee.pdf.

BRCPC Annual Report 2009. 2010.

Annual report of the Baltimore Regional Cooperative Purchasing Committee. Online at www.baltometro.org/reports/BMCAnnual2009.pdf.

Clean Commute Month 2009; Helping to Clear the Air in the Baltimore Region. 2010.

Summary of Clean Commute Month activities in the Baltimore region in 2009. Online at www.baltometro.org/reports/CleanCommute2009.pdf.

Conformity Determination of Transportation Outlook 2035 and the FY 2010 2013 Transportation Improvement Program. July 2009.

Annual update of analyses showing that planned transportation improvements in the region conform with air quality goals. Online at www.baltometro.org/reports/Conformity2010_13.pdf.

Establishing a Bike-Friendly Workplace for Your Baltimore Region Employees.

A brief guide for employers in the region who want to become a bicycle friendly employer. Included are tips on encouraging employees to commute by bike, providing bicycle facilities, and using the Bicycle Commuter Act and tax incentives for employees. Online at www.baltometro.org/bike/BikeCommuterGuide Employers.pdf.

Profile of Travel Trends: a Statistical Abstract for 1980, 1990, 2000, and 2006. June 2009.

Continues a series of reports on transportation trends in the Baltimore region; presents data in a tabular and graphic, display-oriented format. Online at www.baltometro.org/reports/TravelTrends2006.pdf.



To sustain the high quality of life in the Baltimore region, we must all think about how the region will grow and how we are connected. Imagine 2060, grew out of the Baltimore Regional Transportation Board's desire to work with community leaders and other regional stakeholders to develop general agreement on goals and values for a balanced 21st century transportation system. In addition, a key focus of imagine 2060 is to improve accessibility for all and promote livable and sustainable communities throughout the metropolitan area.

The input gathered in the imagine 2060 process will guide the development of PlanIt 2035, the federally mandated, financially constrained 2011 Baltimore Region Long-Range Transportation Plan, as well as future plan updates. During 2010, the BRTB:

- Initiated the effort with a regional workshop for key stakeholders;
- Conducted 15 public workshops and open houses around the region focusing on land use and transportation options and education;
- Sponsored an online values survey; and
- Developed a web site featuring a Learning Center, Speakers Series, Photo Contest, Regional Economic Outlook and more.

The results of this dialogue are already finding their way into PlanIt 2035. The goals have been modified and the process to evaluate potential projects has also been refreshed. The next steps will include scenario planning and convening work groups to delve into issues such as performance measures, transit options, and funding sources.

For more information, visit www.imagine2060.org.

BRCPC – Making Tax Dollars Stretch

The Baltimore Regional Cooperative Purchasing Committee (BRCPC) continues to serve the region by meeting regularly to discuss ways to reduce costs for needed goods and services. Its subcommittees -- Energy Board, Public Works, Minority and Small Business, and Public Schools -- identify potential cost saving opportunities and solicit bids through a lead agency.

Participants in a given contract achieve reduced costs through economy of scale as well as administrative savings. By avoiding a separate bidding process, participants save staff time as well as the costs of computer time, reproduction of documents, paper, envelopes, addressing and postage. Administrative cost savings per bid average about \$1000. In the region, the overall average administrative cost saving for a year is in the \$50,000 range.

Through the BRCPC Minority and Small Business committee, the Baltimore Regional Council (BMC) conducted a Regional Procurement Diversity Expo on September 16, 2010, at the Oregon Ridge Conference Center. 160 businesses attended the event and visited tables staffed by BRCPC, BMC, and procurement and minority advocates from member governments, public schools and community colleges.

Through the efforts of the Energy Board, the region continued to enjoy savings by its unique approach to controlling costs of electricity and natural gas. The region maintained its budgeted costs for electricity despite record setting heat during the summer, and participants were able to purchase natural gas at prices 3-5 percent below budgeted costs during 2010. The Board is evaluating an RFP to hire an electric services provider to handle wholesale purchases from the electricity grid.

Working Towards Sustainability

In October 2008, the BMC Board of Directors created the Regional Sustainability Committee (RSC). Through the RSC, the member jurisdictions of BMC, along with the City of Annapolis and Frederick County, are working to meet the present needs of the region without compromising our ability to meet those needs in the future.

Creating a sustainable region requires a comprehensive approach that addresses the region's economic, social and environmental needs.

The goal of the Committee is to share information and coordinate sustainable efforts throughout the region in order to improve the quality of life for all of our citizens. It is about ensuring that the world our children and grandchildren inherit will be as good as or better than the world today.

The Committee is focusing its efforts in three areas:

- 1. Coordinating regional sustainability programs.
- 2. Fostering cooperation between state and local governments.
- 3. Maximizing partnerships with public, private and quasigovernmental agencies.

On March 29, 2010, the RSC convened a Regional Sustainability Summit of local government employees and active citizens from throughout the Greater Baltimore region. The goals for the Summit were to share meaningful and useful information about sustainable activities; foster new relationships among the attendees; and create a foundation from which BMC members can further their sustainability efforts.

Regional Information Center - The Source for Data about the Baltimore Region

The Regional Information Center (RIC) at BMC, a branch of Baltimore City's Enoch Pratt Free Library system, is a repository for regional and urban planning materials with a focus on local demographic information, economic development, transportation planning, land use and environmental issues. RIC also continues to provide staff support to BMC's Building Permits Data System subscribers and BMC's website content management needs.

Frequent users of the RIC include small and large businesses; non-profit organizations and community groups; government agencies; students; and the media. In Fiscal Year 2010, the Regional Information Center responded to more than 1,900 requests for information, including approximately 275 customized demographic profiles and maps.

Contact the Regional Information Center at 410-732-9570 to request information or make an appointment. The Center is open to the public by appointment between 8:30 a.m. and 4:30 p.m. on weekdays.