Exhibit 2: Top -10 Developments



UPTON, JAMES RUN AND BALTIMORE PENINSULA ARE THE "HOT" RESIDENTIAL DEVELOPMENTS IN THE REGION IN 2023

Rank	Development Name	Туре	Unit Count	RPD	Jurisdiction
1	Upton	MF	761	Ten Hills	Baltimore City
2	James Run	MF/SFA	390	Edgewood/Joppa	Harford County
3	Baltimore Peninsula	MF/SFA	386	South Baltimore	Baltimore City
4	Hunt Valley Town Centre	MF	322	Cockeysville/Timonium	Baltimore County
5	Arundel Gateway/Watershed	SFA	233	Maryland City	Anne Arundel County
6	Waters Landing	SFA	181	Essex	Baltimore County
7	Wellington Farms	SFA/SFD	171	Laurel	Howard County
8	Four Seasons Kent Island	SFD/MF	156	Kent Island	Queen Anne's County
9	Columbia Village	MF	155	Columbia	Howard County
10	Perkins Homes	MF	152	East Baltimore	Baltimore City

RPD* Regional Planning District, Type of Unit** Mixed-Use (Mixed), Multi-Family (MF), Single-Family Attached (SFA), Single-Family Detached (SFD) Source: Baltimore Metropolitan Council Building Permit Data System

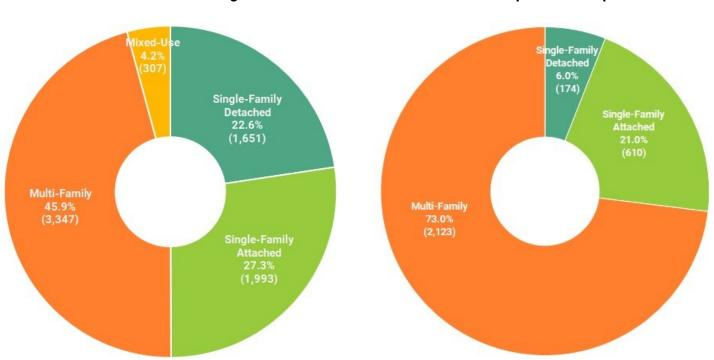
In 2023, a total of 7,298 new residential units were permitted in the Baltimore Region. Exhibit 1 provides a breakdown by unit type of all permitted units in the region. Mixed-use is defined as multi-family with a non-residential portion in the development.

The Top-10 most active residential developments in the region, in terms of the number of units permitted, accounted for 39.8 percent (2,907 units) of all new units permitted in the region. Exhibit 2 provides a breakdown by unit type of these permitted units. Six of the region's seven jurisdictions are captured on the Top-10 residential "hot" development list: Baltimore City, Harford County, Baltimore County, Anne Arundel County, Howard County and Queen Anne's County. Seventy-three percent (73.0 percent) of the 2,907 residential units permitted in the region's Top-10 "hot" developments are exclusively multi-family structures.

The following pages list and map the Top-5 most active residential developments in each jurisdiction, in term of units permitted.

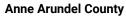
PERMITTED UNITS BY HOUSING TYPE IN 2023

Exhibit 1: Baltimore Region





"HOT" RESIDENTIAL DEVELOPMENTS, BY JURISDICTION, 2023





RPD	Development Name	Unit Count	Туре	Breakdown
Maryland City	Arundel Gateway/Watershed	233	SFA	
Marley Neck	Tanyard Shores	115	SFA/SFD	96/19
Fort Meade	Parkside	94	SFA	
Crofton	Two Rivers	84	SFD	
Fort Meade	Eagle Park Vistas	72	MF	

Baltimore City



RPD	Development Name	Unit Count	Туре	Breakdown
Ten Hills	Upton	761	MF	
South Baltimore	Baltimore Peninsula	386	MF/SFA	373/13
East Baltimore	Perkins Homes	152	MF	
Hamilton	4529 Harford Rd	146	MF	
Lower Park Heights	4700 Park Heights Ave	100	MF	

Baltimore County



RPD	Development Name	Unit Count	Туре	Breakdown
Cockeysville/Timonium	Hunt Valley Town Centre	322	MF	
Essex	Waters Landing	181	SFA	
Security	Patasco Glen	143	SFA	
Rossville	The Villages of Whitemarsh	130	MF/SFA	68/62
Dundalk/Turners Station	1440 Merritt Blvd	84	MF	

Carroll County



Carroll County				
RPD	Development Name	Unit Count	Туре	Breakdown
Mount Airy	Liberty Condos	36	MF	
Mount Airy	Long Reach Farms	36	MF	
Westminster	Stonegate	19	SFD	
Eldersburg	Nell's Acres	14	SFA	
Manchester	Westwood Park	12	MF	

Harford County



riariora county				
RPD	Development Name	Unit Count	Туре	Breakdown
Edgewood/Joppa	James Run	390	MF/SFA	304/86
Bel Air/Fallston	Crossroads at Hickory	116	MF	
Aberdeen/Havre De Grace	Fieldside	88	MF	
Edgewood/Joppa	Ridgelys Reserve	85	SFA/SFD	44/41
Aberdeen/Havre De Grace	Greenway Farm	75	SFA	

Howard County



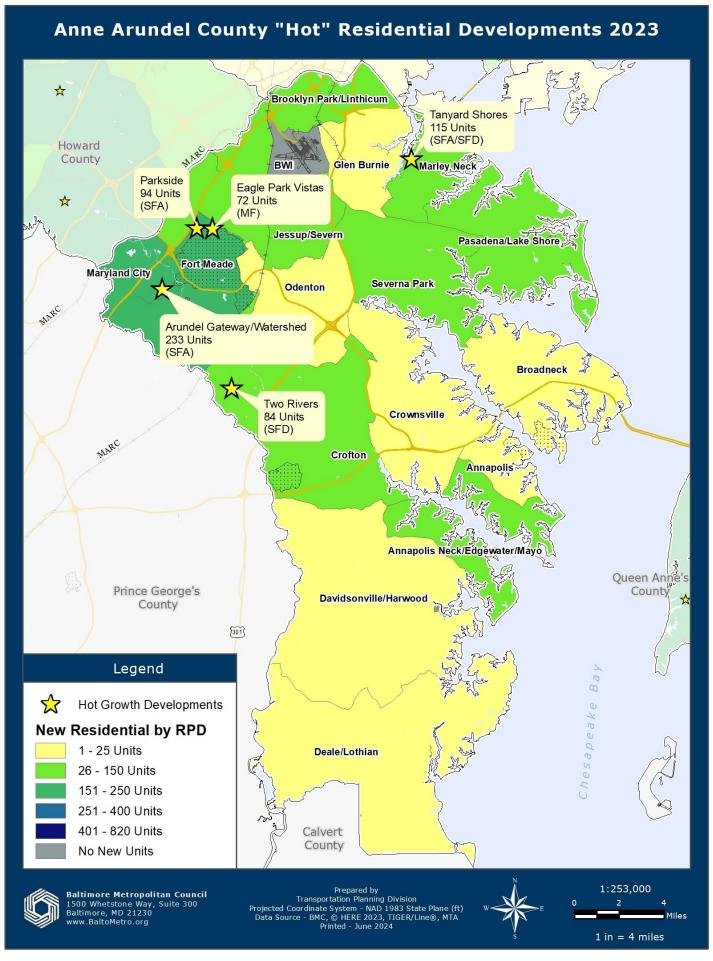
noward County				
RPD	Development Name	Unit Count	Туре	Breakdown
Laurel	Wellington Farms	171	SFA/SFD	97/74
Columbia	Columbia Village	155	MF	
West Friendship	Chapelgate Woods	64	SFA	
West Friendship	Villages at Town Square	56	SFA/SFD	52/4
Ellicott City	Westmount	45	SFA/SFD	43/2

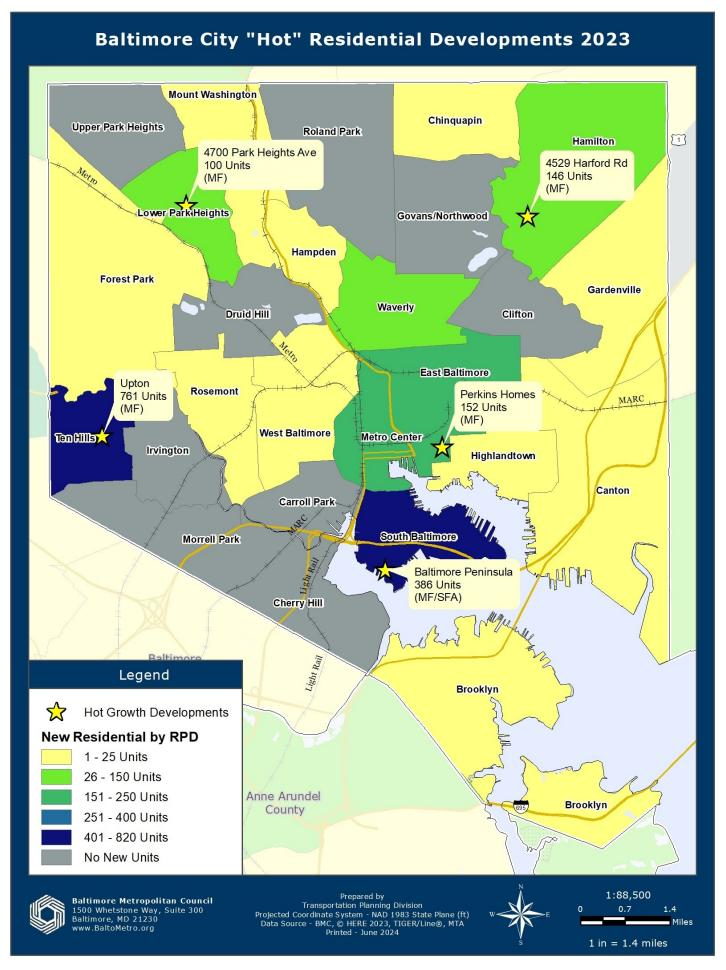
Queen Anne's County

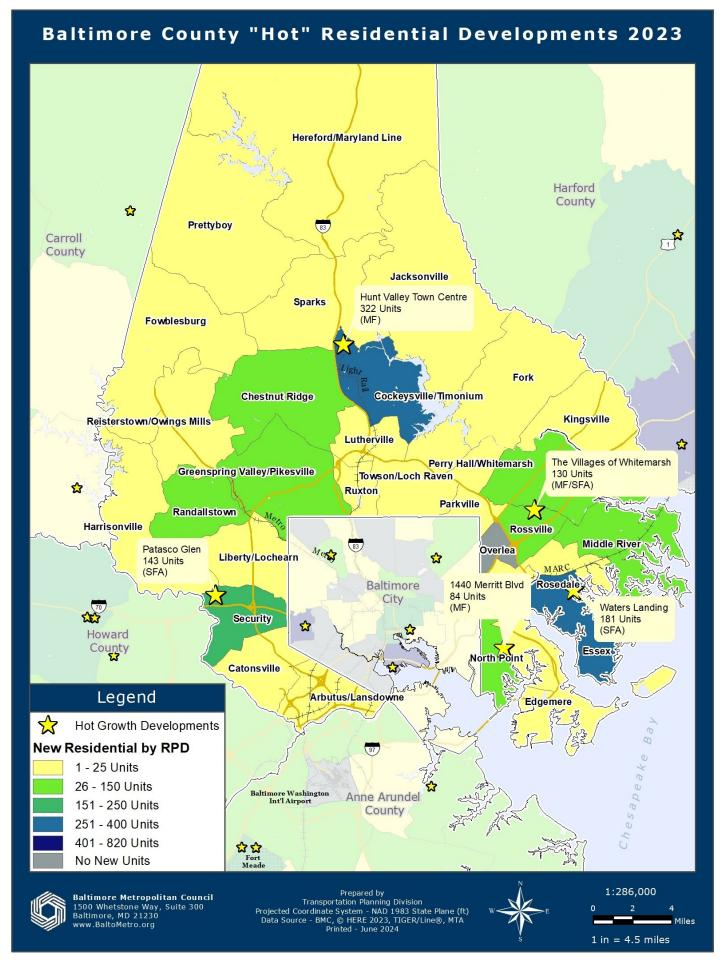


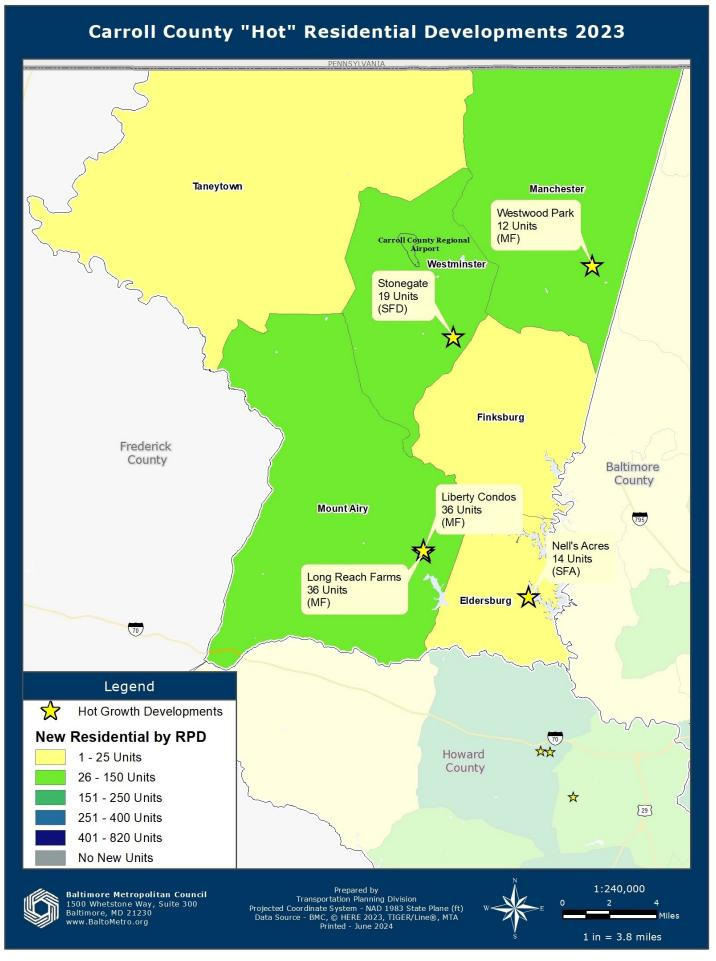
RPD	Development Name	Unit Count	Туре	Breakdown
Kent Island	Four Seasons Kent Island	156	SFD/MF	100/56
Grasonville-Queenstown	Fallen Horse Circle	120	MF	
Grasonville-Queenstown	Perry's Retreat	43	SFD	
Kent Island	Romancoke/Kent Island Estates	32	SFD	
Kent Island	210 Pier One Rd	20	MF	

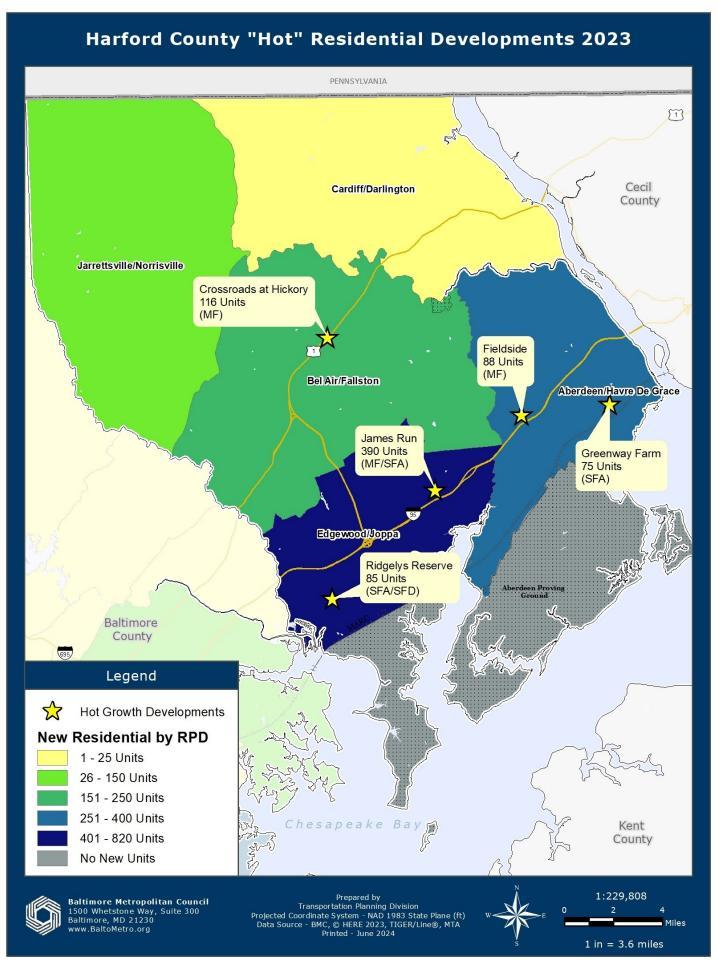
RPD* Regional Planning District, Type of Unit** Mixed-Use (Mixed), Multi-Family (MF), Single-Family Attached (SFA), Single-Family Detached (SFD) Source: Baltimore Metropolitan Council Building Permit Data System

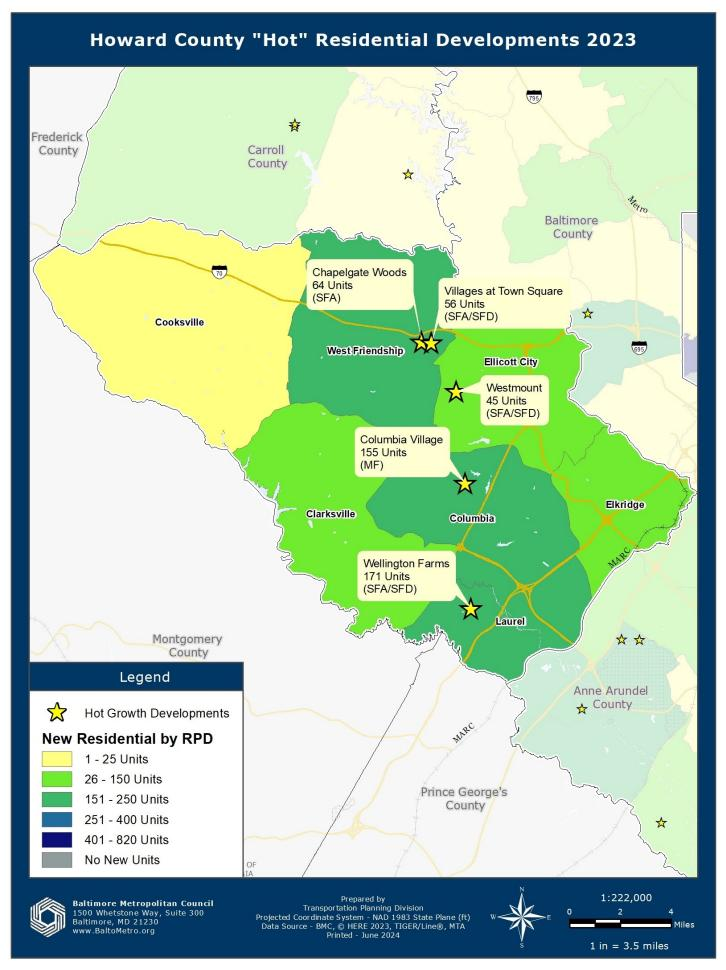


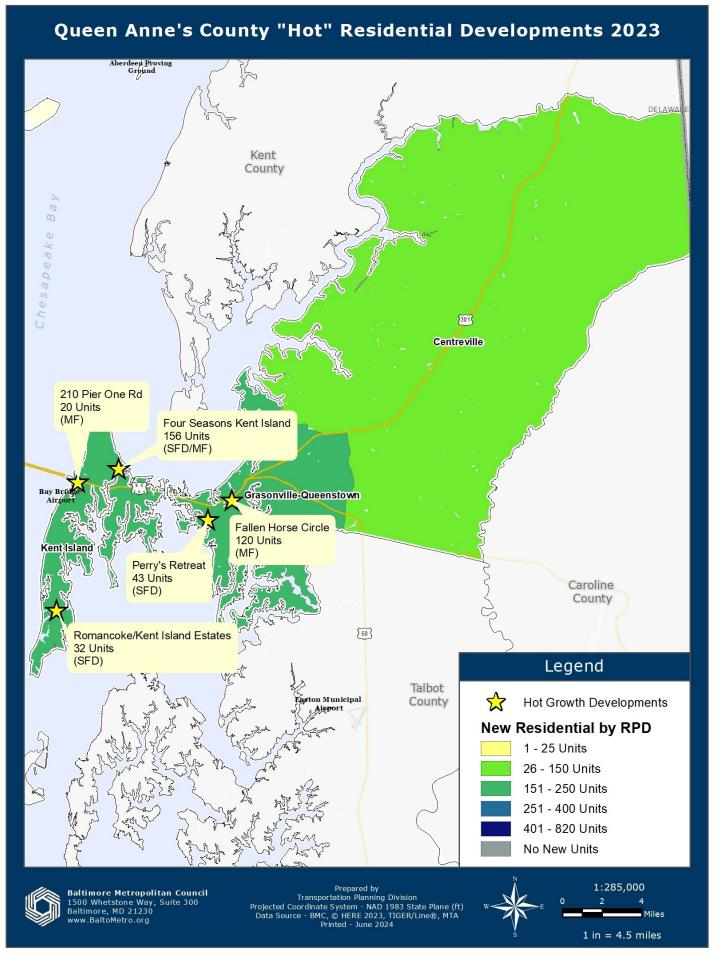












TEN HILLS AND EDGEWOOD/JOPPA ARE THE "HOT REGIONAL PLANNING DISTRICTS" FOR RESIDENTIAL DEVELOPMENT IN THE REGION IN 2023

The Ten Hills Regional Planning District in Baltimore City was the recipient of the most residential units permitted in the Baltimore region during 2023 (820 multi-family units).

The Edgewood/Joppa Regional Planning District in Harford County ranked second in total units permitted with 655. The distribution of units permitted in Edgewood/Joppa: 420 Multi-Family units (64.1% of the RPD unit total) and 235 Single-Family units (35.9% of the RPD unit total). See the map on page 11 for the RPD locations.

New Residential Units Permitted in 2023 - RPDs Ranked By Total Units Permitted

Rank	Location	Single- Family	Multi- Family	Total Units	Rank	Location	Single- Family	Multi- Family	Total Units
1	Ten Hills	-	820	820	43	Edgemere	24		24
2	Edgewood/Joppa	235	420	655	44	Catonsville	22	101	22
3	South Baltimore	64	373	437	45	Taneytown	22	-	22
4	Cockeysville/Timonium	61	322	383	46	Glen Burnie	21	121	21
5	Aberdeen/Havre De Grace	171	114	285	47	Jacksonville	20	-	20
6	Essex	276	121	276	48	Eldersburg	19	123	19
7	Kent Island	160	76	236	49	Deale/Lothian	18	-	18
8	Maryland City	233	12.1	233	50	Hereford/Maryland Line	18	12.1	18
9	Laurel	206	-	206	51	Fowblesburg	16	-	16
10	Metro Center	1	194	195	52	Prettyboy	13	123	13
11	Security	147	30	177	53	Finksburg	13	-	13
12	Columbia	20	155	175	54	Reisterstown/Owings Mills	12	123	12
13	Grasonville-Queenstown	50	120	170	55	Cardiff/Darlington	12	-	12
14	Bel Air/Fallston	52	116	168	56	Cooksville	12	100	12
15	Fort Meade	94	72	166	57	Liberty/Lochearn	11	-	11
16	West Friendship	126	40	166	58	Broadneck	10	123	10
17	East Baltimore	2	152	154	59	Davidsonville/Harwood	10	-	10
18	Hamilton	1	146	147	60	Arbutus/Lansdowne	10	123	10
19	Dundalk/Turners Station	54	84	138	61	Brooklyn	9	-	9
20	Rossville	64	68	132	62	Fork	9	123	9
21	Brooklyn Park/Linthicum	121	-	121	63	Odenton	7	-	7
22	Marley Neck	121	- 12	121	64	Lutherville	7	12	7
23	Ellicott City	118	-	118	65	Towson/Loch Raven	7	-	7
24	Perry Hall/White Marsh	109	12.1	109	66	Kingsville	6	123	6
25	Lower Park Heights	-	100	100	67	Crownsville	5	-	5
26	Mount Airy	26	72	98	68	Annapolis	5	101	5
27	Chase/Bowleys Quarters	94	-	94	69	Sparks	5	-	5
28	Crofton	93	127	93	70	Ruxton	5	123	5
29	Randallstown	35	50	85	71	Parkville	5	-	5
30	Severna Park	30	53	83	72	Gardenville	4	121	4
31	Annapolis Neck/Edgewater/Mayo	78	-	78	73	Harrisonville	4	-	4
32	Jessup/Severn	66		66	74	Middle River	4	12.7	4
33	Waverly	-	64	64	75	Forest Park	3	-	3
34	Elkridge	62	121	62	76	North Point	3	123	3
35	Clarksville	59	-	59	77	Hampden	2	-	2
36	Greenspring Valley/Pikesville	42	121	42	78	West Baltimore	2	121	2
37	Centreville	36	-	36	79	Highlandtown	2	-	2
38	Chestnut Ridge	34	123	34	80	Rosedale	2	123	2
39	Pasadena/Lake Shore	32	-	32	81	Mount Washington	1	-	1
40	Westminster	30	12.7	30	82	Chinquapin	1	12.7	1
41	Jarrettsville/Norrisville	29	-	29	83	Rosemont	1	-	1
42	Manchester	16	12	28	84	Canton	1	121	1

Number of Permitted Residential Units by RPD 2023 PENNSYLVANIA [1] Cecil County County County Baltimore Frederick County 70 Baltimore Howard County Kent County Montgomery County Anne Arundel County [50] **Baltimore City** \$ Talbot ince George's County County New Residential Units 1 - 25 Units 26 - 150 Units 151 - 250 Units Calvert 251 - 400 Units County 401 - 820 Units Baltimore No New Units Anne Arundel No Data 1:600,000 Prepared by Baltimore Metropolitan Council Transportation Planning Division Projected Coordinate System - NAD 1983 State Plane (ft) Data Source - BMC, © HERE 2023, TIGER/Line®, MTA Printed - March 2024 1500 Whetstone Way, Suite 300 Baltimore, MD 21230 www.BaltoMetro.org 10 1 in = 9.5 miles

2023 RESIDENTIAL BUILDING ACTIVITY HOT DEVELOPMENT REPORT

Produced by: Baltimore Metropolitan Council

Crystal McDermott 410.732.0500 ext. 1024 cmcdermott@baltometro.org





The preparation of this document has been financed through funds provided by the U.S. Department of Transportation, (the Federal Highway Administration, and the Federal Transit Administration) with matching shares provided by the Maryland Department of Transportation and the Baltimore Metropolitan Council.

The Baltimore Regional Transportation Board operates its programs and services without regard to race, color, or national origin in accordance with Title VI of the Civil Rights Act of 1964, and other applicable laws.