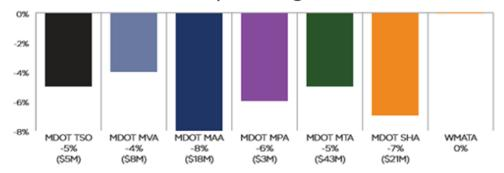
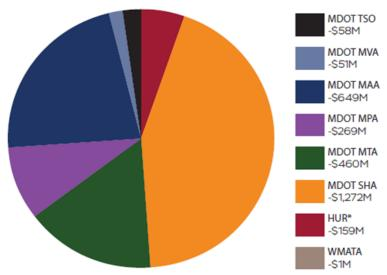


COVID-19 Budget Impacts

MDOT-wide Operating Reductions



MDOT-wide Capital Declines



*Reduction based on statutory formula. Allocations and distribution percentages are preserved

- MDOT MTA received \$392 million in CARES Act funding that will be fully expended by September 2020.
- FY21-26 capital budget reduced by \$150m.
- FY21 operating budget reduced by \$70m.
 - \$27 million for unanticipated COVID-19 expenses such as PPE and other safety precautions.
- MTA continues to move forward –
 prioritizing service for those who need it
 most, applying for grants to fill funding
 gaps, and advancing critical initiatives.

LOTS Funding Allocations

- MDOT MTA supports statewide transit through directly operating transit service and by providing operating and capital grants to LOTS
- LOTS grants include state operating assistance (SSTAP) and suballocated federal transit funds
- MDOT MTA is currently reviewing LOTS funding formulas

LOTS Funding Allocations – SSTAP

- SSTAP allocations are based on a calculation provided by the Maryland Code
 - 60% of funds are divided equally between each County
 - 40% of the funds are allocated among Counties in proportion to their respective percentages of the State's combined elderly and handicapped population

LOTS Funding Allocations – Federal Funds

- Federal formula funding is based on federal formula that includes:
 - Bus and rail revenue vehicle miles
 - Bus passenger miles and fixed guideway route miles
 - Population
 - Population density
- MDOT MTA is the designated recipient of federal funds in the Baltimore region and allocates funds based on ridership and service provided in the region


LOTS Funding Allocations – Ridership

 MDOT MTA provides the majority of transit service in the Baltimore region

Transit Agency	Annual Ridership	Percent of Total
MDOT MTA	96,232,000	95.30%
Annapolis Transit	409,000	0.41%
Anne Arundel County OOT	108,000	0.11%
Baltimore City DOT	2,753,000	2.73%
Baltimore CountyRide	42,000	0.04%
Carroll County Transit	157,000	0.16%
Harford Transit LINK	336,000	0.33%
RTA of Central Maryland	917,000	0.91%
Queen Anne's County Ride	26,000	0.03%
Total	100,980,000	100.00%







Central Maryland Regional Transit Plan



Regional Transit Plan—From Planning to Implementation

Plan development (2019-2020)

Mar.-Jun. 2019

Sep.-Dec. 2019

Apr.-Sep. 2020

Oct. 1, 2020

Plan implementation (2020-2045)

2020 thru 2021

2020 thru 2025 2020 thru 2045

1

5



ANALYZE

Review the current system; Identify opportunities for improvement.

PROPOSE

Review system performance and propose improvements.

PUBLISH

Present findings and recommendations.

Submit to General Assembly

YEAR ONE STRATEGIES

Match regional priorities to funding availability.

FIVE-YEAR WORK PLAN

Annual update of oneyear work plan; measure progress

IMPLEMENT LONG-TERM STRATEGIES

The plan was developed with public input.

60+

Pop-ups and Presentations

10

Regional Open Houses

8

Commission Meetings

5

Interagency Meetings

3.4K

Survey Responses It will be implemented with public input.

Project-based outreach

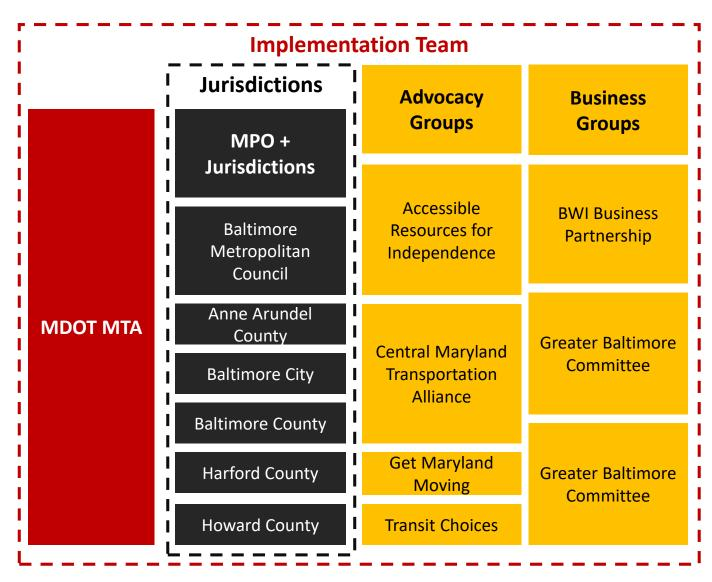
RTP Website + Email List

Virtual or In-Person Presentations



Regional Transit Plan—Implementation Team

- Quarterly meetings with I-Team
 - Separate meetings with jurisdictions as needed
 - Separate project/activity work groups as needed
- Continue working with existing advisory groups
 - Citizens Advisory Council (CAC)
 - Citizens Advisory Committee for Accessible Transportation (CACAT)
 - MARC Riders Advisory Council





Regional Transit Plan—Work Plans and Metrics

- Annually create one-year work plans
- Update existing website a dashboard that tracks progress in an easy to understand way
- Create a dashboard after 2021

Plan	Objectives	Measure	How Often
1	Provide Faster, More Reliable Service	On Time Performance	Annually
		Number of Miles of Dedicated Bus Lanes	Annually
		Number of Intersections With Transit Signal Priority	Annually
		Paratransit On Time Performance	Annually
	Grow Ridership	Ridership Growth	Annually
		Percent of people commuting by transit in the region	Every 5 years
Jobs	Increase Access to Jobs and Opportunities	Percent of Jobs Accessible By Transit	Every 5 years
		Percent of People with Access to Transit	Every 5 years
Improve the Customer Experience		Customer Satisfaction Survey	Annually
		Number of at-grade Pedestrian Crossings	Every 5 years
	Experience	Safety Ranking	Annually
	Be Equitable	Percent of Stops and Stations That Are ADA accessible	Annually
		Number of Bus Shelters in Low-income Areas	Annually
	Prepare for the Future	Percent of Zero-Emission Transit Vehicles in the Fleet	Annually



Regional Transit Plan—Year One Strategies

Reliability	 Install real-time information displays at key transit hubs Design and construct improvements at three transit hubs Install an additional 10 miles of dedicated bus lanes Institute a curb management committee with the local jurisdictions
Ridership	 Pursue transit-oriented development opportunities around rail stations Study extensions of MARC service south into Virginia and north into Delaware Convene a Task Force focused on growing ridership
Access	 Initiate planning studies for two "Early Opportunity" Corridors Initiate and implement five Small Area Transit Plans Coordinate with private shuttles and expand Commuter Choice Maryland
	 Enhance the cleanliness and sanitization of stations, stops and vehicles Identify actions to reduce assaults on operators
Equity	 Create an Equity Manager position at MDOT MTA Include more opportunities for community participation in the planning process Conduct ADA accessibility surveys and implement improvements
	 Prioritize the rehabilitation and replacement of safety and service critical assets Procure zero-emission vehicles and infrastructure for the MDOT MTA bus fleet Conduct a skills and software needs assessment across all providers Participate in the Baltimore Regional Transportation Board study of transit governance and funding



MARYLAND STATEWIDE TRANSIT PLAN









Purpose and Approach

- Address the 50-year vision of transit statewide
 - Define desired performance and customer experience outcomes
 - Convey the benefits of transit and the relationships with economic opportunity, land use, and first mile/last mile access
- Create a framework for coordinated transit service and customer experience
 - Stitch together local and regional plans across the state
 - Understand the technology, policy, and service delivery gaps and opportunities
 - Create an action plan and performance metrics

Plan Development and Outreach

Summer Fall Fall Winter Summer Next 50 Years 2020 2020 2021 2021 2021 **OUTREACH IMPLEMENTATION SURVEY & PROPOSED DRAFT FINAL** Identify and collaborate on short-, Propose vision & goals; **ANALYSIS STRATEGIES PLAN PLAN** identify perspectives, medium-, and long-term Review existing plans and Present findings and Publish draft for public Publish draft for public needs, and strategies strategies; measure and report comment and feedback data; analyze gaps recommendations. comment and feedback progress; update plan

Regional Roundtables, Public Survey, & Virtual Presentations

Regional Roundtables & Virtual Presentations

Continue
Regional Coordination
& Public Engagement

Draft Vision

Maryland's public transit system will **connect people, places and opportunities**, supporting Maryland's economy with **efficient, equitable, sustainable and innovative** transit. Transit riders across the state will experience **convenient and coordinated** travel and a **dignified customer experience**.

Draft Goals



Ensure a safe, secure, and resilient transit system



Provide inclusive, equitable, and accessible transit choices



Deliver a reliable and quality customer experience



Facilitate economic opportunity locally and regionally



Leverage innovative transit infrastructure and technology



Expand and integrate transit options and partnership



Ensure environmental and fiscal sustainability

Learn More and Take the Survey!

- Project webpage: <u>www.mta.Maryland.gov/statewide-plan</u>
- Email questions or request a briefing: <u>MTASTP@mdot.maryland.gov</u>
- Survey is available on the project webpage
 - Available in English and Spanish
 - Available in other languages and formats upon request
 - Closes October 25th at 11:59 p.m.

