

Transportation Alternatives Program FY 2021 Applications

Resolution #21-2

August 25, 2020



TA Program Applications

- MDOT SHA Call for Projects applications due May 29
- MDOT SHA and BMC met on June 29
 - Outstanding Questions
- Funds Available:
 - FY 2021 Baltimore Region:
 - \$2,138,046 available
 - 4 applications / \$4,583,994 in requests
 - FY 2021 Aberdeen/Bel Air South/Bel Air North:
 - \$207,386 available + \$207,386 from FY 2020
 - No applications received



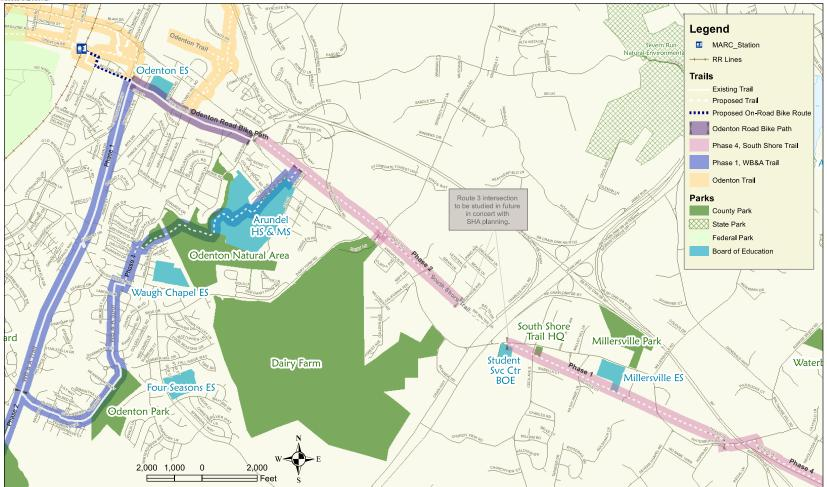


Anne Arundel County South Shore Trail Phase II



South Shore Trail - Grant Support









Anne Arundel County South Shore Trail Phase II Location: Annapolis Road to Bonheur Drive (2 miles)

- Summary: 10 foot-wide paved/ boardwalk hiker/biker trail
- Purpose: provide a recreational/transportation facility to connect residential areas with schools, shopping, employment areas, and the Odenton MARC station
- Vital connection to the WB&A Trail, which is to be extended to Prince George's County via the current Bridge over the Patuxent River project

Type: Construction

- **Category**: Conversion and use of abandoned railroad corridors for trails
- **ROW**: located within abandoned WB&A railroad ROW and Countyowned land

Total Cost: \$4,400,381

- Requested: \$2,199,994
- Match: \$2,200,387 (50%)
- Status: 60% design submitted
 - 100% design June 30
 - Construction to begin April 2022

BMC 🕸

MDOT MTA Transit Priority Initiative: Belair Road Baltimore City







MDOT MTA Transit Priority Initiative: Belair Road Location: Preston Street to Moravia Road (2.4 miles)

- Summary: 0-100% design for bus bulb curb extensions included in Transit Priority Toolkit (TPI includes further evaluation of a dedicated bus lane, other improvements)
- Purpose: improve bus reliability and travel times, enhance pedestrian safety and accessibility at bus stops in high crash corridor
- Immediate benefit to CityLink Brown and Express BusLink 115 passengers
 SMC

Type: Design

Category: Construction, planning, and design of infrastructure projects that will provide safe routes for non-drivers, Safe Routes to School

ROW: within public ROW, including existing bus stops, travel lanes, and parking spaces

Total Cost: \$1,100,000

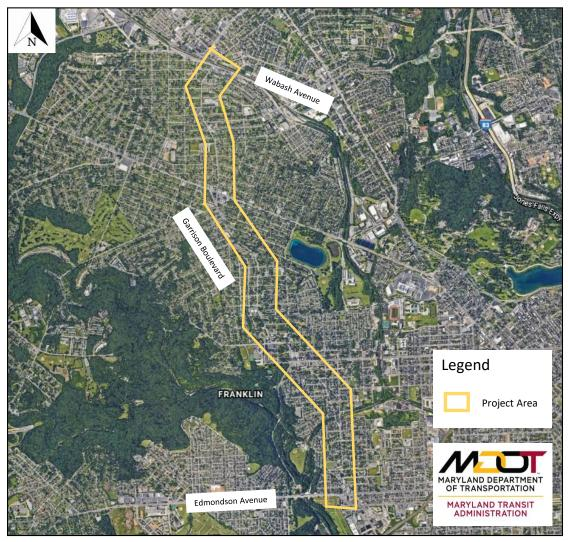
- Requested: \$880,000
- Match: \$220,000 (20%)

Status: 0% design submitted

– Design Complete Jan 2022



MDOT MTA Transit Priority Initiative: Garrison Blvd Baltimore City







MDOT MTA Transit Priority Initiative: Garrison Blvd Location: Wabash Ave to Edmonson Ave (3.7 miles)

- Summary: 0-100% design for bus bulb curb extensions included in Transit Priority Toolkit (TPI includes further evaluation of a dedicated bus lane, other improvements)
- Purpose: improve bus reliability and travel times, enhance pedestrian safety and accessibility at bus stops in high crash corridor
- Immediate benefit to Local Link 80 passengers

Type: Design

Category: Construction, planning, and design of infrastructure projects that will provide safe routes for non-drivers

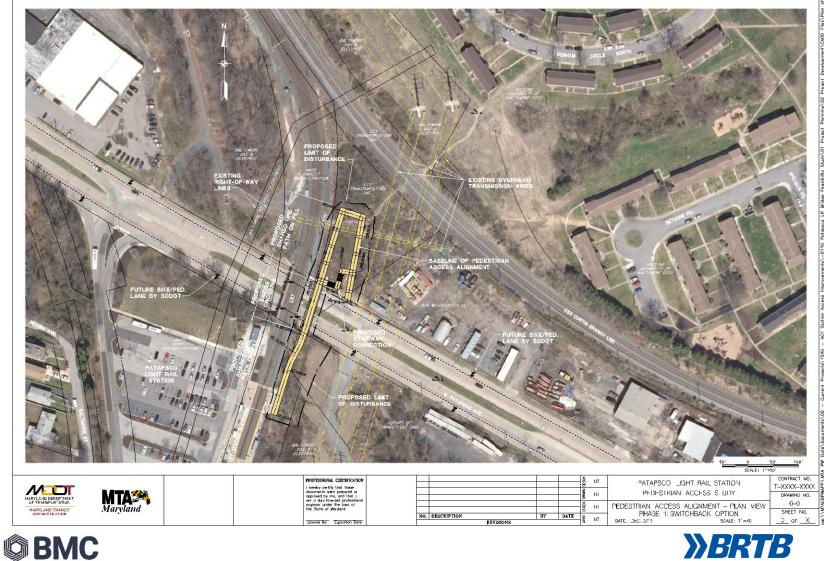
ROW: within public ROW, including existing bus stops, travel lanes, and parking spaces

Total Cost: \$1,100,000

- Requested: \$880,000
- Match: \$220,000 (20%)
- Status: 0% design submitted
 - Design Complete Jan 2022

BMC 🕸

MDOT MTA Patapsco Pedestrian and Bicycle Connection, Baltimore City







MTA Patapsco Pedestrian and Bicycle Connection Location: Cherry Hill to Patapsco Light Rail Station (700 ft)

- Summary: 10-100% design for Phase 1 of a separate ped/bike bridge and path over Patapsco Ave
- Purpose: provide safer connection to Light Rail and improve accessibility/ connectivity to community facilities, businesses, and shopping centers
- Project identified as a safetycritical priority; existing sidewalk is narrow and adjacent to a busy street; riders often walk along or cross tracks

Type: Design

Category: Construction, planning, and design of infrastructure projects that will provide safe routes for nondrivers

ROW: MDOT MTA owns most ROW; easement/fee simple needed from BCDOT, CSX, BGE, 614 W Patapsco LLC, Copart of Connecticut

Total Cost: \$780,000

- Requested: \$624,000
- Match: \$156,000 (20%)

Status: 10% design submitted

– Design complete June 2022

BMC 🕼

FY 2021 BMC TAP Recommendation

Anne Arundel County South Shore Trail Phase II Location: Annapolis Road to Bonheur Drive (2 miles)

Type: Construction (to begin April 2022)

Category: Conversion and use of abandoned railroad corridors for trails

Total Cost: \$4,400,381

- Requested: \$2,199,994
- Anne Arundel County Match: \$2,200,387 (50%)
- BMC TAP: \$2,138,046
- Request from MDOT SHA: \$62,341





For more information

Sheila Mahoney Senior Transportation Planner 410-732-0500 x1008 | smahoney@baltometro.org | www.baltometro.org



@BALTOMETROCOUNCIL



